2016 Community Health Assessment



















Michelle Kirian, MPH
Community Health Assessment Unit
Population Health Division
San Francisco Department of Health





 Using This Report appendix added



Using This Report



Contents

- Notes on race and ethnicity
- · Notes on sex and gender
- · Notes on geographies

Notes on race and ethnicity

Collecting and using data by race and ethnicity is important for monitoring and addressing health inequities and differences. I Racial and ethnic data categories are social-political constructs that should not be interpreted as being genetic, biological, or anthropological in nature but which instead serve to identify underlying conditions which produce disparities. ²

The races/ethnicities represented in this report include those listed in Table 1. Estimates are shown for all race and ethnic groups where data collection methods provide sufficient data.

Notes on sex and gender

According to the World Health Organization, "sex" refers to the biological and physiological characteristics that define men and women. "Gender" refers to the socially constructed roles, behaviors, activities, and attributes that a given society considers appropriate for men and women.³ Gender identities include male, female, trans-male, and trans-female.⁴

While biological, social, and personal history aspects of sex and gender identity may matter for understanding health differences, the data sources used in this report typically do not capture gender accurately or do not have sufficient data to produce stable estimates for each of the possible gender

Table It De	Table II Definitions for racial and ethnic categories					
	Description of race/ethnicity					
Asian	A person having origins in any of the original peoples of the Far East, Southeast Asia (including Philippines), or the Indian subcontinent. Where data are available for Asian subpopulations, such as Chinese or Filipino, estimates for the subpopulations are presented.					
	Includes persons identifying as Asian and or Pacific Islander. Where possible, data for Asians are shown separately from those for pacific Islanders.					
Black/African American (B/AA)	A person having origins of any of the black ethnic groups of Africa.					
Latino(a)	A person having origins in Mexico, Central America, South America, Fuerlo Rico, or Cuba. Latino includes persons self-identifying as Latino, Hispanic, or Chicano, regard-less of race.					
Multi-Ethnic	A person having origins in more than one of the races listed. Excludes persons with a Latino ethnicity.					
Native American	A person having origins in any of the original peoples of North American, Central America, or South America.					
Other	Tables and figures may use "other" where data from multiple race/ethnicities are grouped together due to low numbers of responses.					
Pacific Islander	A person having origins in any of the original peoples of Hawaii, Guam, Samoa, or other Pacific Island.					
Unknown	Tables and Figures may include statistics for persons who decline to respond or enter an invalid race/ethnicity responds.					
White	A person having origins in any of the original peoples of Europe, the Middle East, or North Africa.					

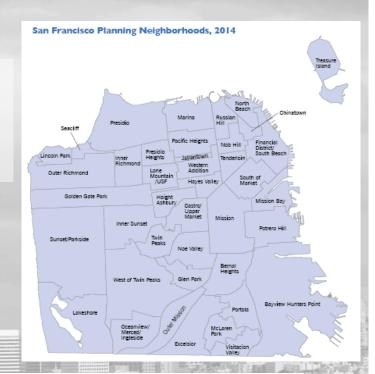
San Francisco Health Improvement Partnership

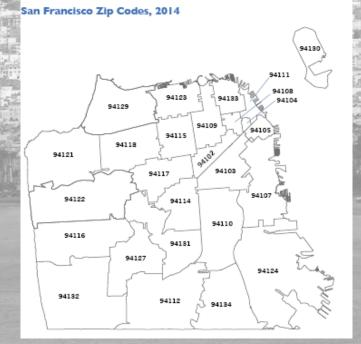
Community Health Needs Assessment Appendices 2016 | 887

- Added a zip code map to the main report
- Added zip code and neighborhood maps to Using this Report appendix
- Added two cross walk tables for neighborhoods to zip codes and zip codes to neighborhoods to the Using this Report Appendix.
- Added link to interactive map. http://bit.ly/sfgeobound

Neighborhood	Zip Codes	Neighborhood	Zip Codes	Neighborhood	Zip Codes
Bayview Hunters Point	94124	Lincoln Park	94121	Potrero Hill	94107, 94110
Bernal Heights	94110	Lone Mountain/USF	94118, 94117, 94115	Presidio	94129
stro/Upper Market	94114, 94217	Marina	94123	Presidio Heights	94118, 94115
Chinatown	94108, 94188, 94111	McLaren Park	94134	Russian Hill	94109, 94133
Excelsion	94112, 94134	Mission	94110, 94108	Seacliff	94121
Financial District/ South Beach	94111, 94104, 94105, 94108, 94103, 94102, 94107	Mission Bay	Mission Bay 94107, 94103		94103, 94107
Glen Park	94131	Nob Hill	94109, 94108, 94133, 94 <i>102</i>	Sunset/Parkside	94132, 94116, 94122, 94132
Golden Gate Park	94122, 94117	Noe Valley	94131, 94114, 94 <i>110</i>	Tenderloin	94102, 94109
Haight Ashbury	94117	North Beach	94133	Treasure Island	94130
Hayes Valley	94102, 94117	Oceanview /Merced/ Ingleside	94112, 94132	Twin Peaks	94131, 94114
Inner Richmond	94118	Outer Mission	94112	Visitacion Valley	94134
Inner Sunset	94122, 94181, 94116, 94117	Outer Richmond	94121, 94118	West of Twin Peaks	94127, 94116, 94112, 94131, 19132
Japantown	94115, 94109	Pacific Heights	94115, 94109, 94123	Western Addition	94115, 94109, 94102
Lakeshore	04100	Portola	04104		

Zip Code	Neighborhoods	Zip Code	Neighborhoods
94102	Hayes Valley, Tenderloin, Western Addition, Financial District/South Beach, Nob Hill	94117	Haight Ashbury, Lone Mountain/USF, Hayes Valley, Castro/Upper Market, Inner Sunset, Golden Gate Fark
94103	South of Market, Mission, Mission Bay, Financial District/South Beach	94118	Inner Richmond, Lone Mountain/USF, Presidio Heights, Outer Richmond
94104	Financial District/South Beach	94121	Lincoln Park, Outer Richmond, Seacliff
94105	Financial District/South Beach	94122	Golden Gate Park, Inner Sunset, Sunset/Parkside
94107	Mission Bay, Pobero Hill, South of Market, Financial District/South Beach	94128	Marina, Paoifio Heights
94108	Chinatown, Financial District/South Beach, Nob Hill	94124	Bayview Hunters Point
94109	Russian Hill, Nob Hill, Pacific Heights, Tenderloin, Western Addition, Japantown	94127	West of Twin Peaks
94110	Mission, Bernal Heights, Potrero Hill, Noe valley	94129	Presidio
94111	Financial District/South Beach, Chinatown	94130	Treasure Island
94112	Excelsior, Outer Mission, Oceanview/Merced/Ingleside, West of Twin Peaks	94181	Glen Park, Inner Sunset, Noe Valley, Sunset/Parkside, Twin Peaks, West of Twin Peaks
94114	Castro/Upper Market, Noe Valley, Twin Peaks	94182	Lakeshore, Sunset/Parkside, Oceanview/Merced/Ingleside West of Twin Peaks
94115	Pacific Heights, Western Addition, Japantown, Lone Mountain/USF, Presidio Heights	94133	North Beach, Russian Hill, Chinatown, Nob Hill
94116	Sunset/Parkside, West of Twin Peaks, Inner Sunset	94134	Portola, Visitacion Valley, McLaren Park, Excelsion





- Name Change: Community Health Assessment (CHA) → Community Health Needs Assessment (CHNA)
- "Using this Report" appendix added
- Map Edits
 - Added a zip code map to the main report
 - Added zip code and neighborhood maps to Using this Report appendix
 - Added two cross walk tables for neighborhoods to zip codes and zip codes to neighborhoods to the Using this Report Appendix.
 - Added link to interactive map. http://bit.ly/sfgeobound
- Typos and Data Errors Corrected (partial list)
 - API mislabel –Page. 14 & Demographics appendix
 - Salmonellosis and pertussis single year data replaced with multiple year aggregate data
 - Title corrected to show population change in table 10 of the demographics datasheet.



- Name Change: Community Health Assessment (CHA) → Community Health Needs Assessment (CHNA)
- "Using this Report" appendix added
- Map Edits
 - Added a zip code map to the main report
 - Added zip code and neighborhood maps to Using this Report appendix
 - Added two cross walk tables for neighborhoods to zip codes and zip codes to neighborhoods to the Using this Report Appendix.
 - Added link to interactive map. http://bit.ly/sfgeobound
- Typos and Data Errors Corrected (partial list)
 - API mislabel –Page. 14 & Demographics appendix
 - Salmonellosis and pertussis single year data replaced with multiple year aggregate data
 - Title corrected to show population change in table 10 of the demographics datasheet.
- Added, "WHEREAS, the Community Health Needs Assessment is a citywide assessment which, in conjunction with the Community Health Improvement Plan, provides a basis for citywide collaborations with the non-profit hospitals and supplements the Department of Public Health, Population Health Division's Strategic Plan; and,"

CHNA Edits

Resolution Edits

- Name Change: Community Health Assessment (CHA) → Community Health Needs Assessment (CHNA)
- "Using this Report" appendix added
- Map Edits
 - Added a zip code map to the main report
 - Added zip code and neighborhood maps to Using this Report appendix
 - Added two cross walk tables for neighborhoods to zip codes and zip codes to neighborhoods to the Using this Report Appendix.
 - Added link to interactive map. http://bit.ly/sfgeobound
- Typos and Data Errors Corrected (partial list)
 - API mislabel –Page. 14 & Demographics appendix
 - Salmonellosis and pertussis single year data replaced with multiple year aggregate data
 - Title corrected to show population change in table 10 of the demographics datasheet.
- Added, "WHEREAS, the Community Health Needs Assessment is a citywide assessment which, in conjunction with the Community Health Improvement Plan, provides a basis for citywide collaborations with the non-profit hospitals and supplements the Department of Public Health, Population Health Division's Strategic Plan; and,"
- Thoughts and concerns on the Community Health Improvement Plan (CHIP) discussed by the Health Commission on April 5, 2016 were passed on to the SFHIP backbone who are developing the CHIP.
 - To discuss how the goals and outcomes of the previous plan relate to the new plan when updating the Health Commission.
 - To be aware of diverse language needs.

CHNA Edits

Resolution Edits

CHIP Development

